<u>CITY OF FORT THOMAS OFFICIALS</u>

MAYOR ERIC HAAS

CITY CLERK MELISSA BECKETT

CITY COUNCIL MEMBERS

JEFF BEZOLD ADAM BLAU BEN PENDERY LAUREN MCINTOSH ERIC STRANGE ANDY ELLISON

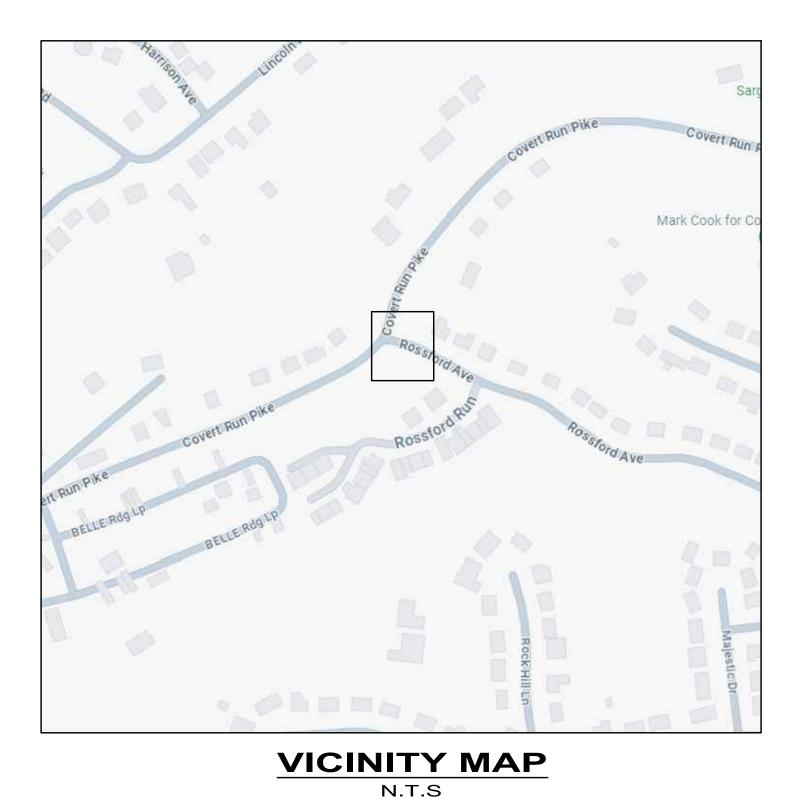
CITY ADMINISTRATOR

PUBLIC WORKS DIRECTOR KEVIN BARBIAN



Know what's below. 811 before you dig.

CITY OF FORT THOMAS CAMPBELL COUNTY, KENTUCKY ROSSFORD AVE CULVERT 220890



P	•

K.T.C SPECIFICATIONS

THE LATEST STANDARD SPECIFICATIONS OF THE KENTUCKY TRANSPORTATION CABINET, INCLUDING CHANGES AND SUPPLEMENTAL SPECIFICATIONS THERETO AND CITY OF FORT WRIGHT DEPARTMENT REQUIREMENTS SHALL GOVERN THIS IMPROVEMENT.

SOURCE OF BOUNDARY INFORMATION

THE BOUNDARY INFORMATION SHOWN ON THESE PLANS IS BASED UPON FIELD BOUNDARY SURVEY BY CT CONSULTANTS, INC.

				consultants engineers architects	planners	
	DATE					
I.E.	REVISION					
	ON					
	BID	7/11/2024	AS SHOWN	MLAC	MLAC	MLAC
	ISSUED FOR:	ISSUE DATE:	SCALE:	DESIGNED BY:	DRAWN BY:	CHECKED BY:
	ROSSFORD AVENUE	CITY OF FORT THOMAS	CAMPBELL COUNTY, KENTUCKY		TITLE SHEET	
	PROJECT NO. 220890 DISCIPLINE CIVIL					
P.E. #71746		SHEET	SHEET			

INDEX OF SHEETS							
PAGE NO.	DWG NAME	SHEET TITLE					
1	TTL	TITLE SHEET					
2	NOTES	NOTES & LEGEND SHEET					
3	МОТ	DETOUR PLAN					
4	PP1	CULVERT PLAN					

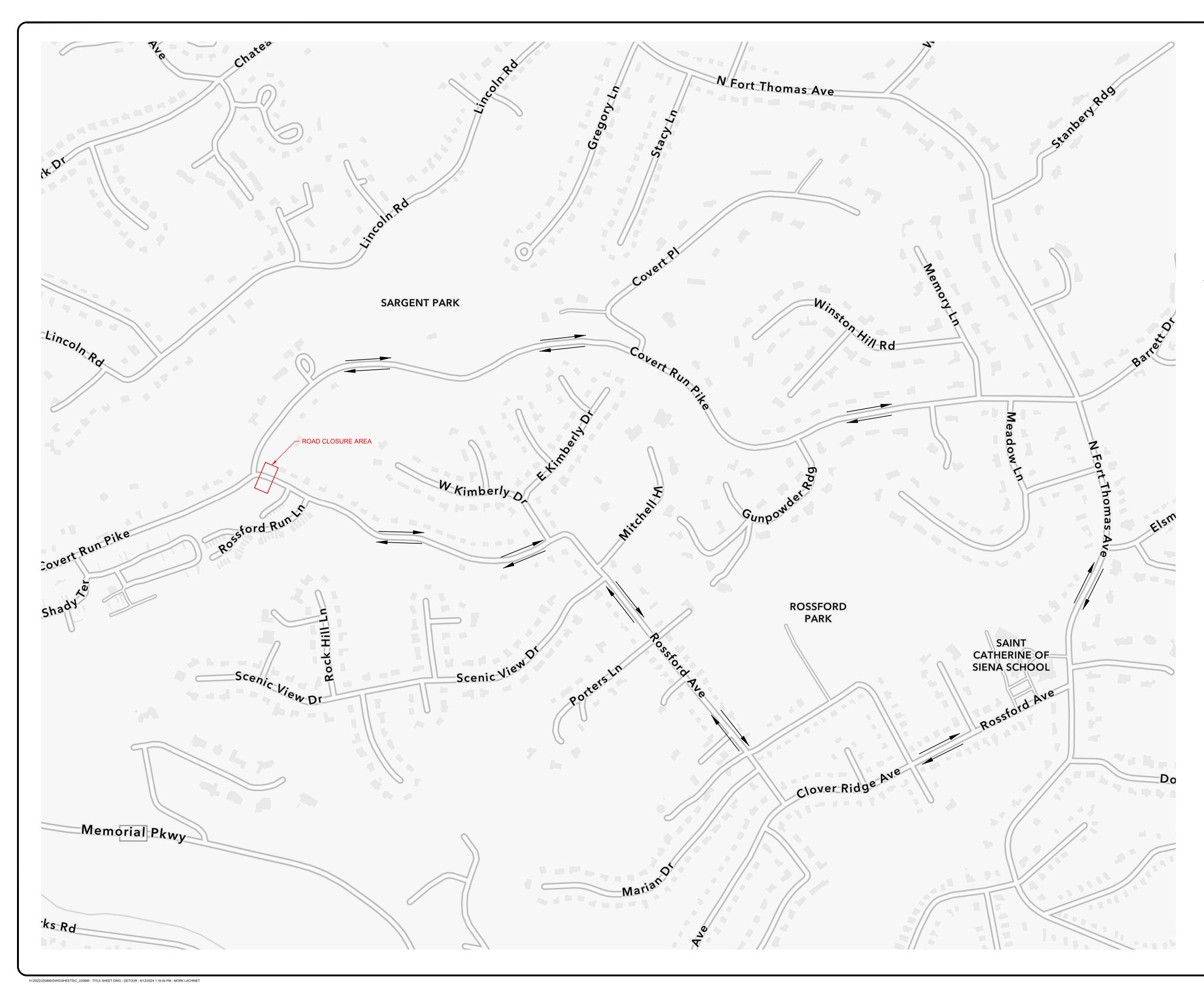
\square	GENERAL NOTES	UTILITY NOTES
1.	ALL CONSTRUCTION SHALL CONFORM TO THESE PLANS AND SPECIFICATIONS, THE LATEST EDITION OF THE CAMPBELL COUNTY SUBDIVISION REGULATIONS AND THE KENTUCKY DEPARTMENT OF HIGHWAYS STANDARD SPECIFICATIONS FOR ROAD AND BRIDGE CONSTRUCTION.	1. THIS PLAN SHOWS THE APPROXIMATE LOCATION OF UNDERGROUND UTILITIES (GAS, WATER, STORM SEWER, SANITARY SEWER, TELEPHONE, ELECTRIC, ETC.). THE PREPARER DOES NOT GUARANTEE THEIR ACCURACY OR CORRECTNESS. THE INFORMATION PROVIDED SHALL BE FIELD VERIFIED PRIOR TO CONSTRUCTION. THE CONTRACTOR SHALL BE
2.	THERE SHALL BE NO DEVIATION FROM THE APPROVED PLANS WITHOUT PRIOR WRITTEN APPROVAL FROM THE OWNER OR THEIR REPRESENTATIVE. ANY DEVIATION FROM THESE PLANS WITHOUT PRIOR WRITTEN APPROVAL SHALL BE AT THE CONTRACTOR'S RISK AND EXPENSE.	RESPONSIBLE FOR MAINTAINING THE UTILITY AS WELL AS THE SERVICE LATERALS AT ALL TIMES DURING CONSTRUCTION. THE CONTRACTOR SHALL PRACTICE CARE DURING THE GRADING AND TRENCH EXCAVATION AND SHALL BE RESPONSIBLE FOR REPLACING ANY
3.	THE CONTRACTOR SHALL OBTAIN THE SERVICES OF A TESTING AGENCY FOR ALL REQUIRED TESTING.	SERVICES THAT ARE DAMAGED DURING CONSTRUCTION AT THEIR EXPENSE.
4.	ALL WORK SHALL BE LIMITED TO THE PROPERTIES AND EASEMENTS IDENTIFIED ON THE PLANS. ANY WORK WITHIN THE PUBLIC RIGHT OF WAY IS SUBJECT TO INSPECTIONS AND ENCROACHMENT PERMITS FROM THE JURISDICTION HAVING AUTHORITY OVER THE RIGHT-OF-WAY. REQUIREMENTS OF SUCH PERMITS ARE INCORPORATED INTO THESE DOCUMENTS BY REFERENCE.	 PRIOR TO ANY EXCAVATION OVER AN EXISTING UTILITY LINE OR SERVICE, CONTRACTOR SHALL HAND EXCAVATE TO EXPOSE THE UTILITY AND DETERMINE LOCATION AND DEPTH. NOTIFY ENGINEER IMMEDIATELY OF ANY CONFLICTS. TOPS OF EXISTING AND PROPOSED CASTING ELEVATIONS ARE SUBJECT TO FINAL ADJUSTMENTS AS APPROVED BY THE ENGINEER AND
5.	ANY DEFECTS IN CONSTRUCTION, INCLUDING MATERIALS OR WORKMANSHIP, SHALL BE REPLACED OR CORRECTED BY THE CONTRACTOR BY REMOVAL AND REPLACEMENT OR OTHER APPROVED METHODS PRIOR TO ACCEPTANCE BY THE OWNER WITH NO ADDITIONAL COMPENSATION.	 4. FORTY-EIGHT (48) HOURS BEFORE EXCAVATION IS TO COMMENCE, THE CONTRACTOR SHALL NOTIFY THE FOLLOWING AGENCIES: THE KENTUCKY UTILITY PROTECTION SERVICE AND ALL OTHER UTILITIES
6.	CONTRACTOR SHALL SUBMIT A PLAN FOR REVIEW AND APPROVAL BY THE ENGINEER THAT WILL INDICATE EQUIPMENT STAGING AREAS, STOCKPILE LOCATION AND SANITATION FACILITIES.	THAT MAY HAVE UNDERGROUND UTILITIES INVOLVING THIS PROJECT AND ARE NON-MEMBERS OF KENTUCKY UNDERGROUND PROTECTION.
7.	ALL OHSA, STATE AND LOCAL SAFETY REGULATIONS SHALL BE FOLLOWED DURING CONSTRUCTION.	5. THE SITE MAY CONTAIN EXISTING PRIVATELY OWNED UTILITIES. THESE HAVE BEEN SHOWN AS ACCURATELY AS POSSIBLE BASED ON EXISTING UTILITY INFORMATION, BUT THE PREPARER OF THESE DOCUMENTS
8.	APPROPRIATE BARRICADES, WARNING LIGHTS, SIGNS, FENCING ETC. SHALL BE ERECTED AROUND THE CONSTRUCTION AREA DURING NON-WORKING HOURS TO ALERT PERSONS OF THE POTENTIAL DANGER ASSOCIATED WITH THE AREA UNDER CONSTRUCTION AS WELL AS TO PREVENT ACCESS BY UNAUTHORIZED PERSONNEL. THE CONTRACTOR IS RESPONSIBLE FOR ENSURING THE SAFETY OF THE GENERAL PUBLIC AS WELL AS ALL CONSTRUCTION PERSONNEL.	DOES NOT ATTEST TO THEIR ACCURACY OR CORRECTNESS. IT SHALL BE THE CONTRACTOR'S RESPONSIBILITY TO CONTRACT WITH A PRIVATE UTILITY MARKING AGENCY TO IDENTIFY AND LOCATE ALL PRIVATE UTILITIES WITHIN THE WORK SITE. THIS MAY INVOLVE THE EXCAVATION AND UNCOVERING OF UTILITIES TO VERIFY LOCATION. NOTIFY ENGINEER IMMEDIATELY OF ANY CONFLICTS. CONTRACT SHALL MAKE RECORDS OF ALL PRIVATE UTILITIES ENCOUNTERED DURING THE PROJECT.
9.	ANY EXISTING ROADWAY, LAWN, CURB, SIDEWALK OR OTHER APPURTENANCE DISTURBED DURING CONSTRUCTION NOT DESIGNATED FOR REMOVAL OR REPLACEMENT SHALL BE RESTORED BY THE CONTRACTOR WITHOUT ADDITIONAL COMPENSATION TO A CONDITION EQUAL TO OR BETTER THAN THAT WHICH EXISTED PRIOR TO DISTURBANCE.	 RECORD DRAWINGS OF NEW UTILITY SERVICES SHALL BE PREPARED BY THE CONTRACTOR AND SUBMITTED TO THE OWNER UPON COMPLETION OF THE PROJECT.
10.	ANY TEMPORARY UTILITY REQUIRED BY THE CONTRACTOR (ELECTRIC, WATER ETC.) SHALL BE AT THE SOLE EXPENSE OF THE CONTRACTOR.	STORM & SANITARY NOTES
11.	THE CONTRACTOR SHALL PRESERVE ALL BENCHMARKS, PROPERTY LINE REFERENCES, REFERENCE POINTS, STAKES AND ANY OTHER SURVEY REFERENCE. IN CASE OF DISTURBANCE THE CONTRACTOR SHALL REPLACE THEM AT THE CONTRACTOR'S EXPENSE, BE RESPONSIBLE FOR ANY ERRORS THAT MAY BE CAUSED BY THEIR LOSS OR DISTURBANCE.	 ALL STORM AND SANITARY ITEMS SHALL BE IN ACCORDANCE WITH THE LATEST SPECIFICATIONS AND DETAILS FROM SD1. CONTRACTOR SHALL BE REQUIRED TO MAINTAIN STORM AND SANITARY
12.	ALL PROPOSED CONCRETE PAVEMENT ABUTTING EXISTING PAVEMENT SHALL BE DOWELED INTO EXISTING CONCRETE PAVEMENT USING A $\frac{1}{2}$ " DEFORMED DOWEL WITH 9" MINIMUM EMBEDMENT.	 SEWER FLOW THROUGHOUT THE PROJECT, FOR THE DURATION OF CONSTRUCTION. ALL COST FOR THE ABOVE SHALL BE INCIDENTAL TO THE CONTRACT. 3. IF REQUIRED, CONTRACTOR SHALL BE RESPONSIBLE FOR CONTACTING
13.	THE CONTRACTOR SHALL COMPLY AT ALL TIMES WITH APPLICABLE FEDERAL, STATE AND LOCAL LAWS, PROVISIONS, AND POLICIES GOVERNING SAFETY AND HEALTH, INCLUDING THE FEDERAL CONSTRUCTION SAFETY ACT (PUBLIC LAW 91-54), FEDERAL REGISTER, CHAPTER XVII, PART 1926 OF TITLE 29 REGULATIONS, OCCUPATIONAL SAFETY AND HEALTH REGULATIONS FOR CONSTRUCTION, AND SUBSEQUENT PUBLICATIONS UPDATING THESE REGULATIONS.	 AND SCHEDULING STORM AND SANITARY SEWER INSPECTIONS AS SET OUT IN THE PRECONSTRUCTION MEETING. 4. CONNECTIONS INTO EXISTING OR PROPOSED STORM OR SANITARY SEWER STRUCTURES OR PIPES SHALL BE COMPLETED BY A CERTIFIED TAPPER BY SD1. 5. ROOF DRAINS, FOUNDATION DRAINS AND OTHER CLEAN WATER
14.	THE CONTRACTOR SHALL BE RESPONSIBLE FOR EXAMINING THE AREAS AND CONDITIONS UNDER WHICH THE PROJECT IS TO BE CONSTRUCTED PRIOR TO THE SUBMISSION OF THE BID. SUBMISSION OF A BID SHALL BE CONSTRUED TO MEAN THE CONTRACTOR HAS REVIEWED THE SITE AND IS FAMILIAR WITH THE CONDITIONS AND CONSTRAINTS OF THE SITE.	 CONNECTIONS TO THE SANITARY SEWER SYSTEM ARE PROHIBITED. CONTRACTOR SHALL ASSURE THAT THERE IS POSITIVE DRAINAGE TO THE INLETS UPON PLACEMENT OF NEW PAVEMENT ALL PIPES SHALL BE REINFORCED CONCRETE PIPE PER KTC 810.03
15.	CONTRACTOR SHALL SUBMIT SHOP DRAWINGS FOR ANY PROPOSED PIPE, HEADWALLS, BACKFILL, WATER PROOFING, AGGREGATE, UNDERDRAINS AND SIMILAR MATERIALS REQUIRED TO PERFORM THE WORK DESCRIBED IN THESE PLANS, SHOP DRAWINGS ARE TO BE APPROVED AND ON ORDER PRIOR TO MOBILIZATION TO THE SITE.	
16.	CONTRACTOR SHALL MAKE REASONABLE EFFORTS TO MINIMIZE THE DISRUPTION TO THE RESIDENCES AND FACILITATE A TIMELY INSTALLATION ON THE PROJECT.	
17.	THIS PROJECT IS COVERED UNDER A NATION WIDE PERMIT, GREAT CARE SHALL BE TAKEN TO AVOID EXCESS DISTURBED AREA.	
18.	CONSTRUCTION SEQUENCING SHALL ENSURE THAT THE GAS MAIN BE RESTORED AND OPERATIONAL PRIOR TO NOV 1ST.	
19.	AN ALTERNATE BID FOR UTILIZING 72" CIRCULAR PIPE INSTEAD OF ELLIPTICAL PIPE SHALL BE PROVIDED. MODIFICATIONS TO THE JUNCTION STRUCTURE AND HEADWALLS MAY BE REQUIRED WHEN USING 72" CIRCULAR PIPE.	
		GAS NOTES 1. ALL WORK RELATING TO GAS MAINS OR GAS SERVICE LINES SHALL BE
		COMPLETED IN ACCORDANCE WITH THE RULES AND REGULATIONS OF DUKE ENERGY
		2. CONTRACTOR IS RESPONSIBLE FOR COORDINATING TEMPORARY RELOCATION OF ANY GAS LINES.
		ELECTRIC NOTES
		 ALL WORK RELATING TO ELECTRIC LINES SHALL BE COMPLETED IN ACCORDANCE WITH THE RULES AND REGULATIONS OF DUKE ENERGY CONTRACTOR IS RESPONSIBLE FOR COORDINATING TEMPORARY RELOCATION OF ANY ELECTRIC LINES.

	MAINTENANCE OF TRAFFIC NOTES		
	ALL MAINTENANCE OF TRAFFIC PROCEDURES SHALL MEET THE REQUIREMENT OF THE MANUAL OF UNIFORM TRAFFIC CONTROL DEVICES AND SECTION 112 OF KTC STANDARD SPECIFICATIONS. THE CONTRACTOR SHALL MAINTAIN ACCESS TO LOCAL TRAFFIC (ACCESS TO RESIDENCES WITHIN CONSTRUCTION LIMITS) AT ALL TIMES. THE CONTRACTOR SHALL PROVIDE SUFFICIENT SIGN, WARNING LIGHTS, BARRICADES, OR OTHER NECESSARY DEVICES MAKE THE SITE SAFE TO THE TRAVELING PUBLIC. IT SHALL BE THE CONTRACTOR'S RESPONSIBILITY TO SUBMIT TO THE ENGINEER AND THE OWNER A TRAFFIC CONTROL PLAN FOR THIS PROJECT.		GS GS ELEC CATV TEL- I WS
	PRIOR TO ANY CONSTRUCTION, THE CONTRACTOR SHALL NOTIFY THE CITY OF FORT THOMAS AND THE FORT THOMAS POLICE DEPARTMENT. AT ALL TIMES, EMERGENCY VEHICLES SHALL BE GIVEN ACCESS. RESIDENTS OF THE PROJECT AREA SHALL BE ALLOWED ACCESS TO THEIR		— RD — —
	ALTERNATE ROUTES OR CONTINUOUS TRAFFIC CONTROL SHALL BE EMPLOYED WHEN A PUBLIC WAY IS TEMPORARY BLOCKED DURING CONSTRUCTION, INCLUDING PEDESTRIAN AND BICYCLE FACILITIES. ADVANCED NOTICE SIGNS IN ACCORDANCE WITH THE MUTCD SHALL BE EMPLOYED.	X	X
6.	CONTRACTOR SHALL INCLUDE DETOUR SIGNAGE AS PART OF THE BID.		~~~~~~~~~~~~~~~~~~~~~~~~~~~~~~~~~~~~~~
	GRADING AND EROSION CONTROL NOTES		GAS-
1.	ALL DISTURBED AREAS ARE TO BE RESTORED (SEEDED AND MULCHED) BY THE CONTRACTOR AND SHALL PROCEED WITH JOB PROGRESSION. THE CONTRACTOR SHALL ALSO BE RESPONSIBLE FOR REMOVING ANY EXCESS MATERIALS AT THE SITE AND MAINTAINING ALL SEEDED AND MULCHED AREAS UNTIL PROJECT COMPLETION AND FINAL INSPECTION PER KDOT SPEC. 212. ALL DISTURBED AREAS SHALL BE RESTORED WITHIN TWENTY-ONE (21) DAYS AFTER CONSTRUCTION.		GS GS
	ALL APPLICABLE RECOMMENDATIONS IN KENTUCKY'S BEST MANAGEMENT PRACTICES MANUAL SHALL BE FOLLOWED BY THE CONTRACTOR, INCLUDING SEEDING OF DISTURBED GROUND.		
3.	ADDITIONAL BMP'S AND EROSION AND SEDIMENT CONTROL MEASURES MAY BE REQUIRED AS DEEMED NECESSARY. ALL COST FOR ABOVE SHALL BE INCLUDED IN LUMP SUM BID FOR EROSION CONTROL AND WATER POLLUTION CONTROL.	x	FOC
4.	ALL EXCAVATION IS CONSIDERED UNCLASSIFIED AND THE CONTRACTOR SHALL BE RESPONSIBLE FOR MEANS, METHODS AND MATERIALS OF CONSTRUCTION. THE DESIGN ENGINEER SHALL NOT BE RESPONSIBLE FOR THE SUITABILITY OF MATERIAL UNDERLYING THE PROJECT SITE. THE CONTRACTOR SHALL PERFORM ANY INVESTIGATIONS OR TESTING NECESSARY TO ADEQUATELY DETERMINE OR ESTIMATE TO THEIR SATISFACTION ANY EXISTING SITE CONDITION WHICH COULD AFFECT HIS BID OR THE PERFORMANCE OF THE PROPOSED IMPROVEMENTS. THIS COULD INCLUDE, BUT NOT BE LIMITED TO, UNSUITABLE OR UNSTABLE SOIL/SUBSURFACE CONDITIONS, ROCK, WATER (PERCHED OR FREE), OBSTRUCTIONS ETC.		• • • •
5.	ALL TREES AND OTHER VEGETATION WITHIN THE PROJECT LIMITS THAT INTERFERE WITH CONSTRUCTION SHALL BE REMOVED, INCLUDED STUMP REMOVAL.	F ¹	EXIS
6.	THE CONTRACTOR SHALL REMOVE ALL SURPLUS DEMOLISHED AND WASTE MATERIALS, INCLUDING TREES, STUMPS, TRASH AND DEBRIS, FROM THE PROJECT LIMITS AND DISPOSE OF OFF-SITE. IN NO INSTANCE SHALL MATERIAL BE BURIED ON-SITE.	(MB) 	EXIS EXIS EXIS
7.	THE CONTRACTOR SHALL REMOVE FROM THE SITE ALL MATERIAL DEEMED UNSUITABLE FOR EMBANKMENT BY THE OWNER'S REPRESENTATIVE AND BE DISPOSED OF OFF-SITE.	EP PB	EXIS
8.	THE CONTRACTOR SHALL PROVIDE FINAL GRADING TO WITHIN 1" OF GRADES SHOWN ON THE PLANS.	- <u> </u>	EXIS
9.	TOPSOIL SHALL BE STRIPPED AND SOCKPILED FROM ALL AREAS TO BE GRADED, TO WHATEVER DEPTH ENCOUNTERED, AND IN A MANNER TO PREVENT INTERMINGLING WITH UNDERLYING SUBSOIL. SOILD SHALL NOT BE STOCKPILED NEAR THE EDGE OF EXCAVATIONS OR WITHIN DRIP LINES OF TREES TO REMAIN.	EM E	EXIS
10	. EXCESS SOIL GENERATED FROM TRENCH EXCAVATIONS SHALL BE INCORPORATED IN THE UNIT PRICE BID FOR EXCAVATION INCLUDING EMBANKMENT CONSTRUCTION. ANY EXCESS SOIL UNABLE TO BE PLACED ON-SITE OR DEEMED UNSUITABLE FOR EMBANKMENT BY THE ENGINEER SHALL BE DISPOSED OF OFF-SITE.	GM S ^{GV} GF	EXIS EXIS EXIS
11	. THE CONTRACTOR SHALL FOLLOW THE RECOMMENDATIONS IN THE SUBSURFACE EXPLORATION AND GEOTECHNICAL ENGINEERING REPORT FOR EXCAVATION AND EMBANKMENT TO CONSTRUCT THE IMPROVEMENTS AND ACHIEVE THE FINISHED GRADES SHOWN ON THE PLANS.	¢ (EXIS EXIS EXIS
12	. NO SLAG, RIVER GRAVEL, RECYCLED PORTLAND CEMENT CONCRETE, RECLAIMED ASPHALT CONCRETE PAVEMENT OR RECLAIMED BITUMINOUS AGGREGATE BASE SHALL BE USED AS FILL.	o ^{sco}	EXIS EXIS
13	. EXPOSED PAVEMENT SUBGRADE AREAS SHALL BE MAINTAINED IN CONDITIONS TO PREVENT PONDING OF WATER AFTER RAINS.		
14	 ALL EXISTING AND PROPOSED MANHOLE COVERS, VALVE BOXES, ETC. LOCATED WITHIN PEDESTRIAN ACCESS SHALL BE FLUSH MOUNTED WITH THE WALKING SURFACE. 		EXIS
15	. SLOPE ALL PAVING AND LANDSCAPE AREAS AWAY FROM THE BUILDING AT A MINIMUM OF 1%	(T) DCO TP	EXIS EXIS
16	. THE ENGINEER MAKES NO REPRESENTATION AS TO A BALANCED EARTHWORK SITE. THE CONTRACTOR SHALL BE RESPONSIBLE FOR PROVIDING THE FINAL SITE GRADES AS INDICATED ON THE GRADING PLAN, INCLUDING THE IMPORT OR EXPORT OF MATERIAL IF REQUIRED TO ACHIEVE THE PROPOSED GRADES. ADDITIONALLY, THE CONTRACTOR SHALL BE RESPONSIBLE FOR THE PROPER REMOVAL AND DISPOSAL OF ALL SURPLUS EARTHWORK, DEBRIS OR WASTE FROM THE SITE. ALL COST FOR THE ABOVE SHALL BE INCLUDED IN THE CONTRACTORS BID PRICE FOR EXCAVATION AND/OR EMBANKMENT.		EXIS EXIS EXIS EXIS
17	. THE CONTRACTOR SHALL PROTECT STRUCTURES, UTILITIES, SIDEWALKS, PAVEMENTS AND OTHER FACILITIES TO REMAIN FROM DAMAGE CAUSED BY EARTHWORK OPERATIONS.	€ ^{BM#} ^{TB} B#	EXIS TES
	. MAINTENANCE OF ALL TEMPORARY AND PERMANENT EROSION AND SEDIMENT CONTROL FACILITIES IS THE RESPONSIBILITY OF THE CONTRACTOR(S)		
19	. CONTRACTOR SHALL PROVIDE WRITTEN DOCUMENTATION OF REPAIR AND/OR REPLACEMENT OF BMP'S		

SYMBOL LEGEND								
GAS GAS	EXISTING GAS LIN	IE						
	GS GS EXISTING GAS SERVICE							
	 EXISTING ELECTRIC (UNDERGROUND / OVERHEAD) EXISTING CABLE (UNDERGROUND / OVERHEAD) 							
TEL-UG / / TEL-OH	EXISTING TELEPH	EXISTING TELEPHONE (UNDERGROUND / OVERHEAD)						
WAT WAT WS WS								
\$74 ====== \$74 =====								
RD — — RD — — RD — — RD — — RD —	EXISTING ROOF D	RAIN			٤	្ ស	S	
SAN SAN SAN						liteo	nen	
FOC FOC					į	er ignitects architects	planners	
x x x x x x x					1			
650648					visor	nts		
EX. R/W	EXISTING RIGHT (DF WAY			1 ad	tar		
	EXISTING PROPER				iste(n		
					your trusted advisor	su		
	EXISTING TREE LI	NE) Q	00		_
GAS GAS	PROPOSED GAS L	INE						
GS GS GS GS								
							/	
TV-UG CATV-OH EL-UG / / TEL-OH		· ,						
	PROPOSED WATE	R MAIN	DATE					
WSWSWS	PROPOSED WATE		DA					
·	PROPOSED UNDE							
		RDRAIN / DOWNSPOUT COLLECTOR COMBO						
SAN-FM	PROPOSED SANIT PROPOSED SANIT							
FOC FOC	PROPOSED FIBER	OPTICS						
x x x x x x x	PROPOSED FENC PROPOSED CONT		REVISION					
		. ,	REV					
	PROPOSED RIGHT							
	PROPOSED PROP							
	PROPOSED GUAR							
		LINE / CLEARING LIMITS						
	PROPOSED DISTL		Q					
EXISTING FLAGPOLE	¢ ²	PROPOSED FLAGPOLE		+	7	0	0	0
EXISTING MAILBOX	/ MB	PROPOSED MAILBOX	BID	7/11/2024	NWOHS	MLAC	MLAC	MLAC
EXISTING SIGN	-0-	PROPOSED SIGN		- 1/2	AS SH			
EXISTING CABLE PEDESTAL	СР	PROPOSED CABLE PEDESTAL				~		
EXISTING ELECTRIC PEDESTAL	EP	PROPOSED ELECTRIC PEDESTAL	FOR:	DATE:		ED BY:	B≺:	ED BY:
EXISTING PULL BOX	РВ	PROPOSED PULL BOX	SSUED FOR:	ISSUE D	SCALE:	DESIGNED	DRAWN BY:	CHECKED
EXISTING GROUND LIGHT	©⊱ ,	PROPOSED GROUND LIGHT	IS6	S	sc	DE	DR	Ч С
EXISTING LIGHT POLE	-`	PROPOSED LIGHT POLE				Γ		
EXISTING ELECTRIC METER	EM	PROPOSED ELECTRIC METER						
EXISTING ELECTRIC MANHOLE	Ø	PRPOSED ELECTRIC MANHOLE						
EXISTING GAS METER	GM	PROPOSED GAS METER					⊢	
EXISTING GAS VALVE	\otimes^{GV}	PROPOSED GAS VALVE					ш	
EXISTING GAS BOX	GF /	PROPOSED GAS BOX	IЩ	ງ ທ	¥		Ш	
EXISTING UTILITY POLE	ϕ	PROPOSED UTILITY POLE			U		I	
EXISTING GUY WIRE / ANCHOR	(PROPOSED GUY WIRE / ANCHOR			NTC		S	
EXISTING SANITARY MANHOLE	Ø	PROPOSED SANITARY MANHOLE		U U	X E N			
EXISTING SANITARY CLEANOUT	o ^{sco}	PROPOSED SANITARY CLEANOUT		ſĒ	بر ح		Ζ	
EXISTING STORM MANHOLE	0	PROPOSED STORM MANHOLE			ν Η Ζ		Ш	
EXISTING SINGLE / DOUBLE CURB INLET		PROPOSED SINGLE / DOUBLE CURB INLET		1 0 1 0 1 0			Ű	
EXISTING CATCH BASIN		PROPOSED CATCH BASIN		jű	00			
EXISTING STORM CLEANOUT	o ^{DCO}	PROPOSED STORM CLEANOUT	ΙĽ				~ ~	
EXISTING TELEPHONE MANHOLE	\bigcirc	PROPOSED TELEPHONE MANHOLE) \ \ \	BE			
EXISTING TELEPHONE PEDESTAL	TP	PROPOSED TELEPHONE PEDESTAL	l S	ľĒ	MPE		S Ш	
EXISTING FIRE HYDRANT	1	PROPOSED FIRE HYDRANT		ס (<			
EXISTING WATER METER	WM WV	PROPOSED WATER METER	╽╙		Û		0	
EXISTING WATER VALVE		PROPOSED WATER VALVE					0 Z	
EXISTING BUSHES / TREES	×XX	REMOVE EXISTING BUSH / TREE						
EXISTING SURVEY BENCHMARK		PROPOSED SLOPE DIRECTION						
TEST BORING LOCATION								
					PROJE	CT NO.		
				2	20	89	0	
				N	10-	ГЕ	5	
			5	SHEET			OF	

2

4



MAINTENANCE OF TRAFFIC NOTES:

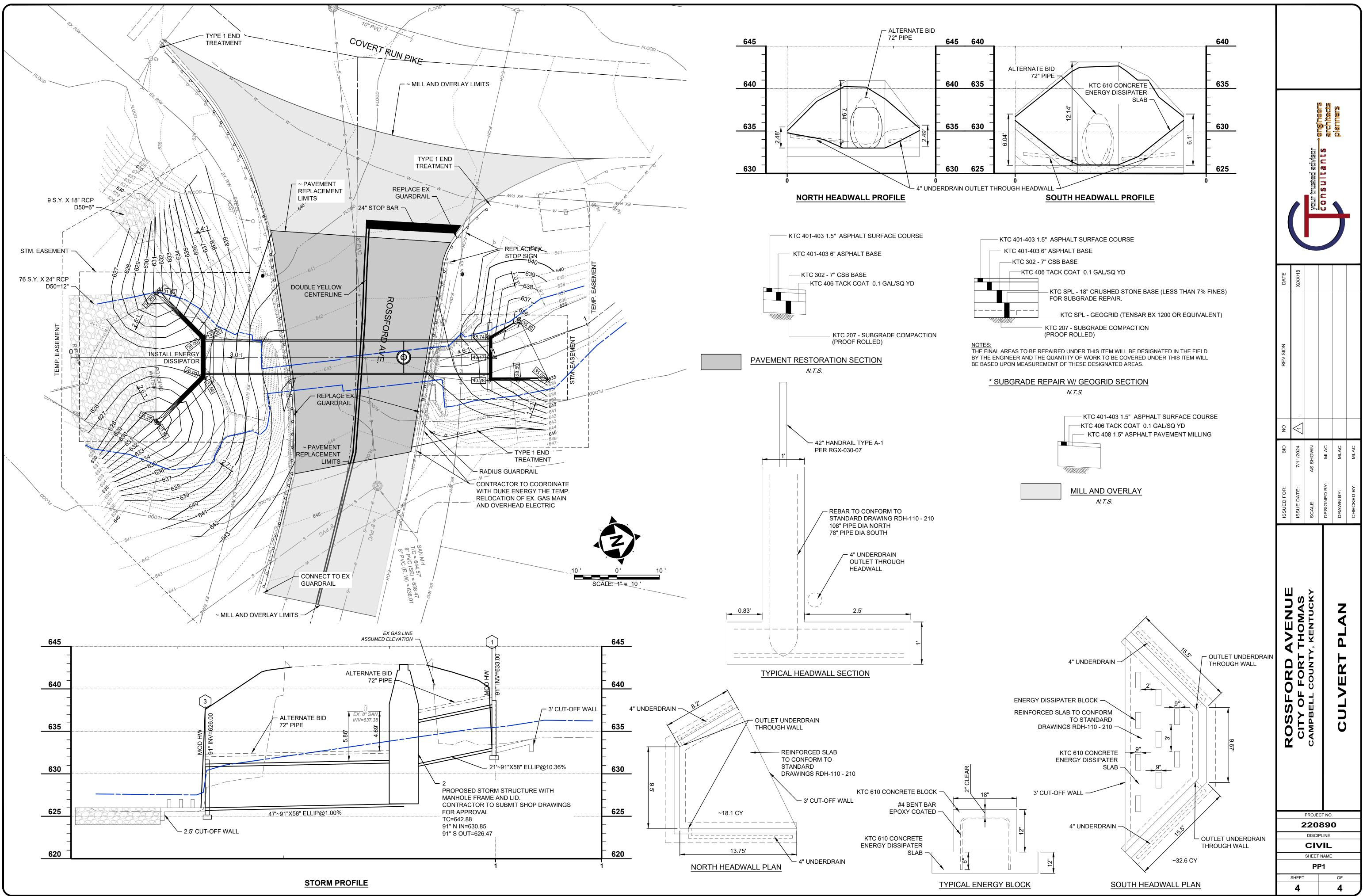
ALL MAINTENANCE OF TRAFFIC PROCEDURES SHALL MEET THE REQUIREMENTS OF THE MANUAL OF UNIFORM TRAFFIC CONTROL DEVICES AND SECTION 112 OF THE LATEST EDITION OF THE KENTUCKY TRANSPORTATION CABINET STANDARD SPECIFICATIONS. THE CONTRACTOR SHALL MAINTAIN ACCESS TO LOCAL TRAFFIC (ACCESS TO RESIDENCES WITHIN THE CONSTRUCTION LIMITS) AT ALL TIMES. THE CONTRACTOR SHALL PROVIDE SUFFICIENT SIGNS, DRUMS, WARNING LIGHTS, BARRICADES OR OTHER NECESSARY DEVICES TO MAKE THE SITE SAFE TO THE TRAVELING PUBLIC.

PRIOR TO ANY CONSTRUCTION, THE CONTRACTOR SHALL NOTIFY THE CITY OF FORT THOMAS, FORT THOMAS FIRE DEPARTMENT, AND THE FORT THOMAS POLICE DEPARTMENT. AT ALL TIMES, EMERGENCY VEHICLES SHALL BE GIVEN ACCESS.

RESIDENTS OF THE PROJECT AREA SHALL BE ALLOWED ACCESS TO THEIR PROPERTY AT ALL TIMES.

EACH DRIVEWAY SHALL BE ACCESSIBLE WHENEVER POSSIBLE. WHEN PORTLAND CEMENT CONCRETE CONSTRUCTION AFFECTS A DRIVEWAY, THE CONTRACTOR SHALL NOTIFY THE AFFECTED OWNERS 24 HOURS IN ADVANCE AND ADVISE THEM TO FIND ALTERNATIVE PARKING FOR A PERIOD OF AT LEAST 10 CALENDAR DAYS AFTER THE POUR. ALTERNATIVE PARKING SHALL INCLUDE "ON STREET" PARKING WITH ACCESS TO THE PROPERTY. TEMPORARY SIDEWALKS, ETC. WILL BE NECESSARY TO PREVENT PERSONS FROM WALKING IN MUD IN ORDER TO ENTER THEIR PROPERTY. TEMPORARY BRIDGES, RAILINGS ETC. WILL BECOME NECESSARY IN ORDER TO CROSS FORMED CURB LINES, EXCAVATED AREAS BEHIND CURB LINES AND WALKWAYS, ETC.

		your trusted advisor	consultants engineers architects	planners	
DATE					
REVISION					
0N					
BID	7/11/2024	AS SHOWN	MLAC	MLAC	MLAC
ISSUED FOR:	ISSUE DATE:	SCALE:	DESIGNED BY:	DRAWN BY:	СНЕСКЕД ВУ:
ROSSFORD AVENUE CITY OF FORT THOMAS CAMPBELL COUNTY, KENTUCKY				DETOUR PLAN	
PROJECT NO. 220890 DISCIPLINE CIVIL					
	SHEET		NAME	OF	
	3			4	



H:\2022\220890\DWG\SHEETS\C_220890 - PLAN AND PROFILE.DWG - PLANANDPROFILE - 6/27/2024 2:27:30 PM - MORK LACHNIET